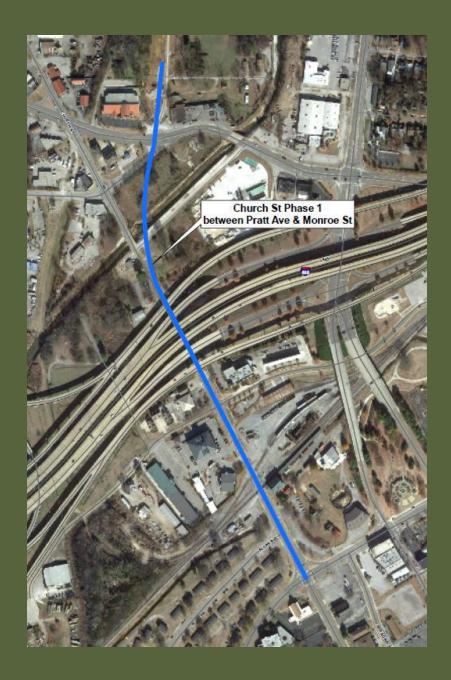
Huntsville MPO Project Update

May 17, 2023

Church Street Phase I between Pratt Avenue and Monroe Street

Status: Project Complete

Project Cost: \$15,627,660



Northern Bypass from Pulaski Pike to US Hwy 231/431



Status: Plans are 95% complete. ROW acquisition to be completed soon. Utility relocation design work underway.

Estimated Cost: \$47,000,000

Martin Road between Zierdt Road and Laracy Drive



Status: Two separate projects that will be built in phases.

Phase I: Substantially Complete

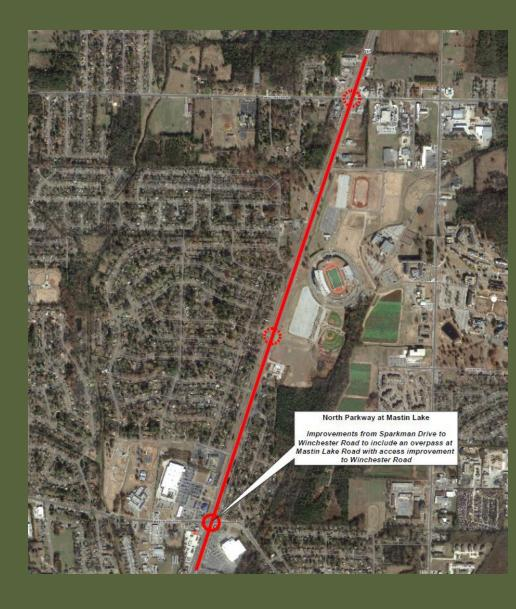
Phase II is scheduled for FY 2023

Project Cost: \$35,000,000 (Both Phases)

North Parkway at Mastin Lake Road

Status: Bids received April 2023

Project Cost: \$45,000,000



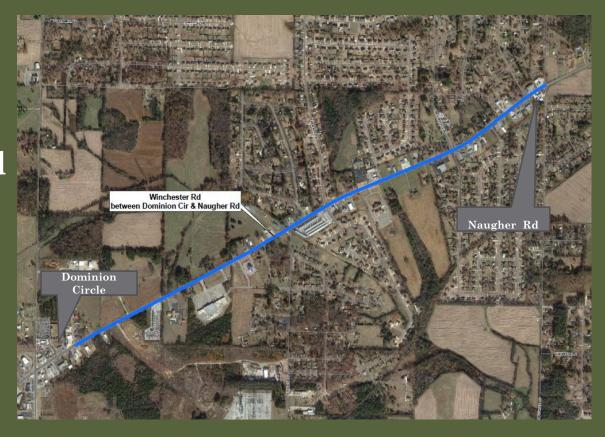
Access
Management
on US 231
between
Weatherly
Road and
Hobbs Road

Status: Plans are 65% complete. Environmental Document almost complete.

Estimated Cost: \$15,000,000



Winchester Road from Dominion Circle to Naugher Road



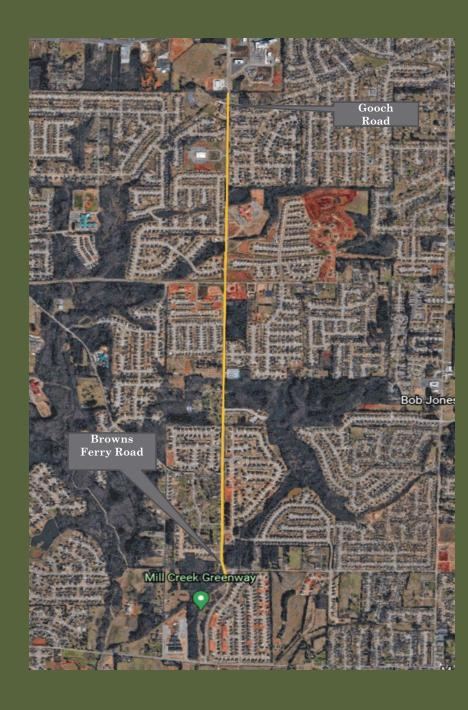
Status: Plans are 90% complete. Right-of Way Acquisition ongoing. Utility relocation design work to begin soon.

Estimated Cost: \$15,500,000

Improvements to Balch Road from South of Browns Ferry Road to North of Gooch Road

Status: Plans are 90% complete.

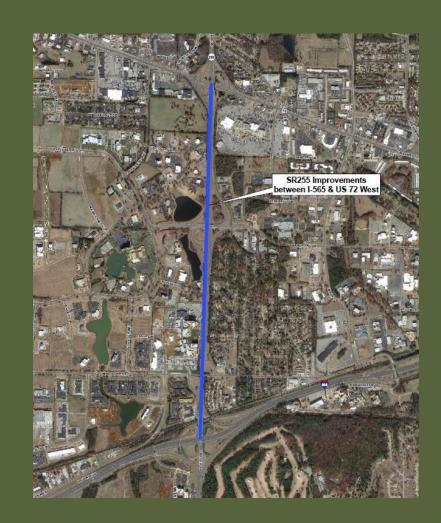
Estimated Cost: \$2,325,000



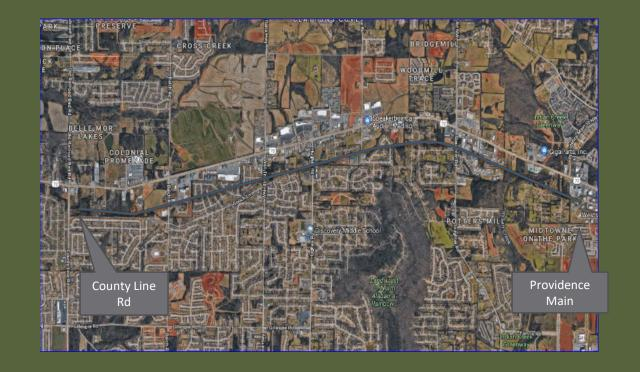
SR 255 (Research Park Boulevard) Widening from US 72 to south of Old Madison Pike

Status: Substantially Complete

Project Cost \$23,415,000



US 72 West between Providence Main and County Line Road



Status: Public Involvement Meeting held May 2022. The project will be broken into multiple phases. Environmental Document will pace schedule.

Phase I: FY 2023 (Plans 90% complete)
Dates for additional phases not identified at this time.

Estimated Total Cost: \$85,000,000

SR-53 Widening from Taurus Drive to Harvest Road

Status: Plans 85% complete

Project Cost (Total): \$8,000,000

Projected Start Date: FY 2024



Madison
Boulevard
from
Westchester
Road to
Flagstone
Drive



Status: Plan development underway

Project Cost: \$5,600,000

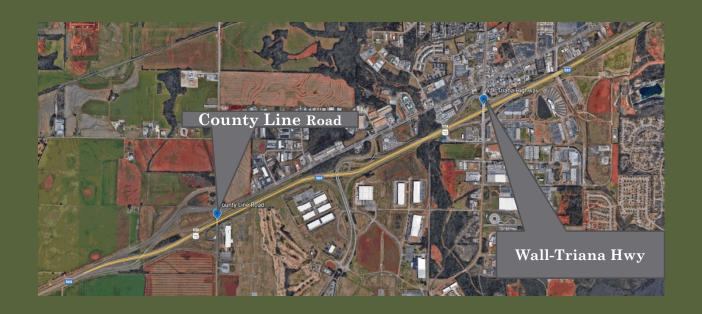
Four Bridge Replacements on Old Hwy 431



Status: Project substantially complete.

Project Cost: \$13,500,000

I-565 Additional Lanes from County Line Road to Wall-Triana Highway



Status: Plans 85% complete.

Projected Start Date: FY 2023

Estimated Cost: \$46,800,000

Jeff Rd
Additional
Lanes from
South of
Capshaw Road
to North of
Douglas Rd



Status: Plans 70% Complete, Virtual Public Involvement concluded April 2021. ROW acquisition anticipated to begin this fiscal year.

Projected Start Date: FY 2025

Estimated Cost: \$13,500,000

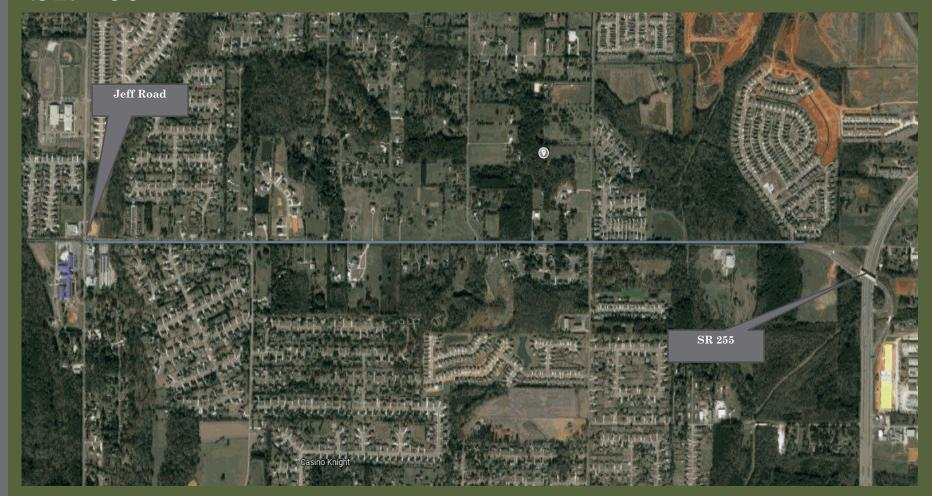
Intersection
Improvements
on Wall-Triana
Highway at
Graphics Drive



Status: Approximately 15% complete.

Estimated Cost: \$1,879,600

Widening Blake Bottom Road from Jeff Road to SR 255



Status: Plans complete. ROW acquisition underway.

Projected Start Date: FY 2023

Estimated Cost: \$8,784,500

Harvest Road

Intersection
Improvements
on SR 53 at
Harvest,
McKee and Old
Railroad Bed
Roads



Old Railroad Bed Road

McKee Road

Status: Plans 90% complete.

Projected Start Date: FY 2023

Estimated Cost: \$5,000,000

Arsenal East Connector **Bob Wallace Avenue** Goss Road Redstone Arsenal **Patton Road**

Status: Preliminary Engineering underway.

Projected Start Date: FY 2024

Estimated Cost: \$30,000,000

Total Amount of Work in Design and Construction

\$416,931,760