# Huntsville MPO Project Update

May 21, 2025

Northern Bypass from Pulaski Pike to US Hwy 231/431



Status: Utility work is ongoing. Grading work and drainage structure construction is underway. Project approximately 40% complete.

Project Cost: \$43,000,000

Martin Road between Zierdt Road and Laracy Drive



Status: Two separate projects that will be built in phases.

Phase I: Project Complete

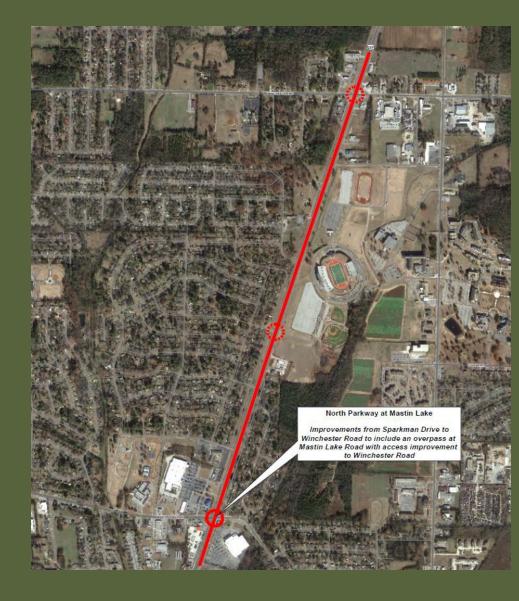
Phase II: Utility relocation is underway. Bridge foundation construction is underway. Grading and drainage work is underway east of Bradford Creek. Project approximately 25% complete.

Project Cost: \$42,000,000 (Both Phases)

### North Parkway at Mastin Lake Road

Status: Under construction Approx. 45% complete.

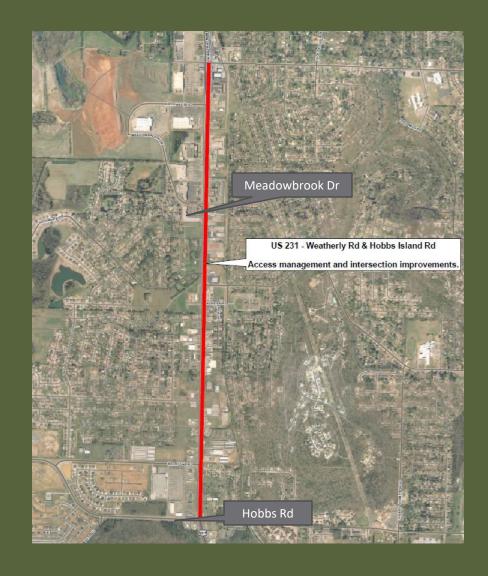
Project Cost: \$44,200,000



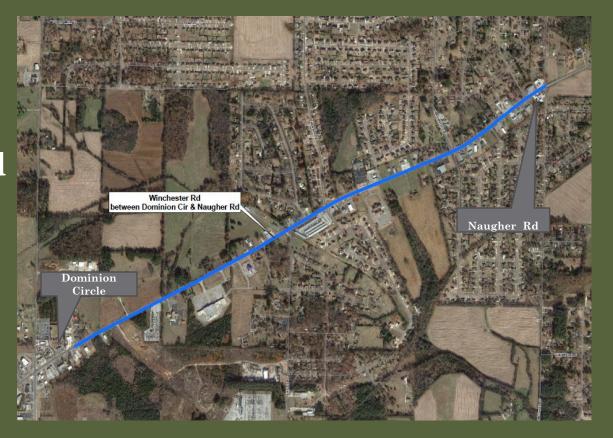
Access
Management
on US 231
between
Weatherly
Road and
Hobbs Road

Status: Plans are 85% complete. ROW acquisition to begin soon.

Estimated Cost: \$15,000,000



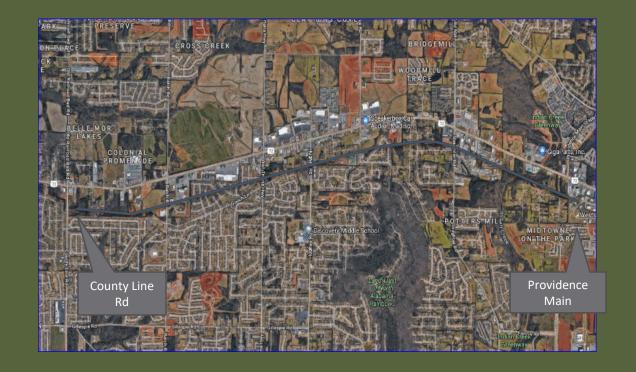
Winchester Road from Dominion Circle to Naugher Road



Status: Plans are 90% complete. Right-of Way Acquisition ongoing. Utility relocation design work to begin soon.

Estimated Cost: \$28,000,000

US 72 West between Providence Main and County Line Road



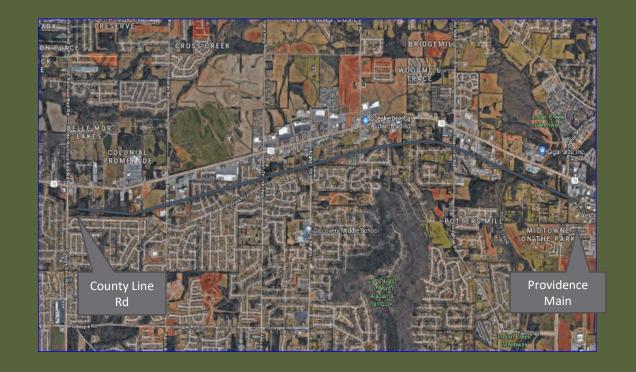
#### Phase I – Huntsville Memorial Gardens to Providence Main

Status: Draft EA (environmental document) to be submitted soon.

Phase I: FY 2027 (Plans 90% complete)

Estimated Cost: \$18,000,000

US 72 West between Providence Main and County Line Road

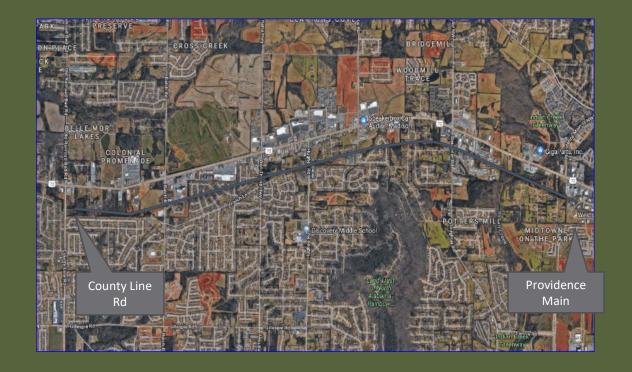


#### Phase II – Walnut Street to Huntsville Memorial Gardens

Status: Preliminary Engineering authorized, consultant under contract to complete design. Construction scheduled for FY 2029

Estimated Cost: \$36,000,000

US 72 West between Providence Main and County Line Road



#### Phase III – County Line Road to Walnut Street

Status: Preliminary Engineering scheduled to start FY 25, Construction planned for FY 2030

Estimated Cost: \$38,200,000

SR-53
Widening from
Taurus Drive
to Harvest
Road

Status: Plans complete, ROW Acquisition on-going, Utility relocation underway.

Estimated Cost: \$10,000,000



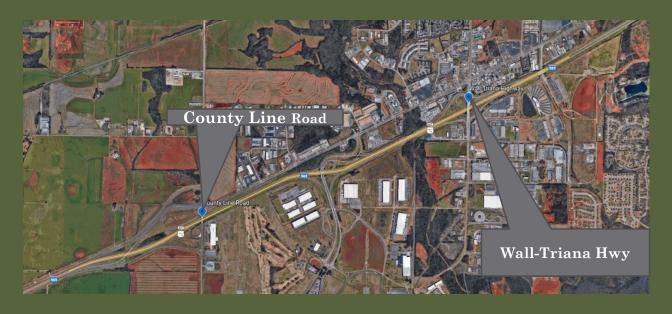
Madison
Boulevard
from
Westchester
Road to
Flagstone
Drive



Status: Project is approximately 95% complete.

Estimated Cost: \$4,200,000

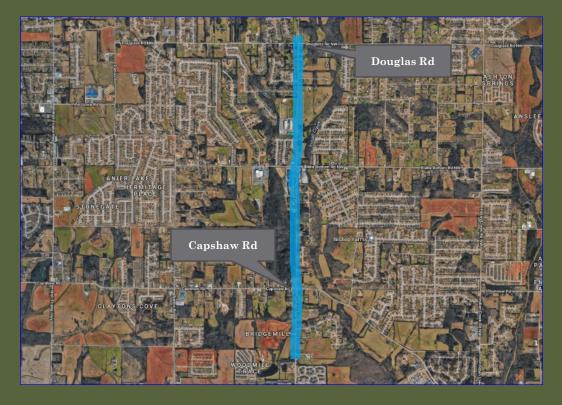
## I-565 Additional Lanes from County Line Road to Wall-Triana Highway



Status: Contractor working west to east on project. Bridge Contractor is working on bridges over Intergraph Way. The project is approximately 15 % complete.

Estimated Cost: \$41,800,000

Jeff Rd
Additional
Lanes from
South of
Capshaw Road
to North of
Douglas Rd

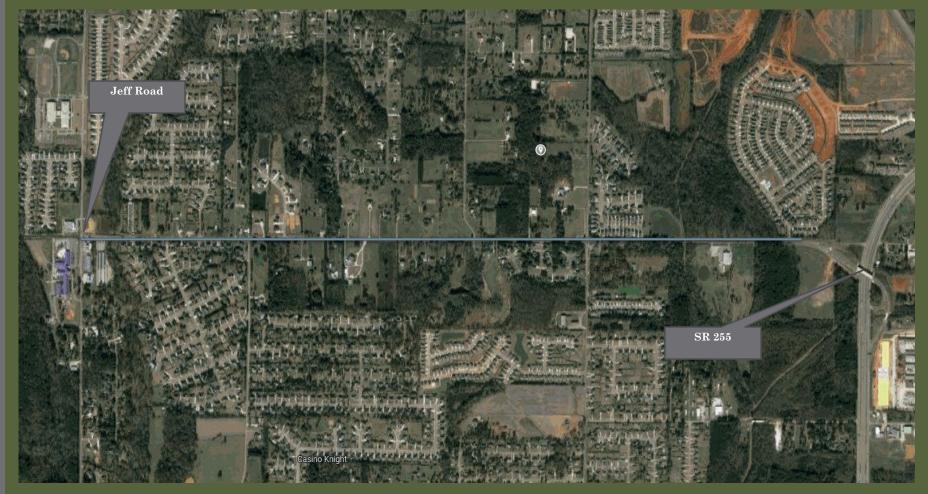


Status: Plans 85% complete, environmental document approved. ROW acquisition anticipated to begin this year.

Projected Start Date: FY 2026

Estimated Cost: \$13,500,000

## Widening Blake Bottom Road from Jeff Road to SR 255



Status: Plans and ROW acquisition complete. Utility work is underway. Construction project to be bid by county later this year.

Estimated Cost: \$20,805,000



Status: Work underway, approximately 75% complete.

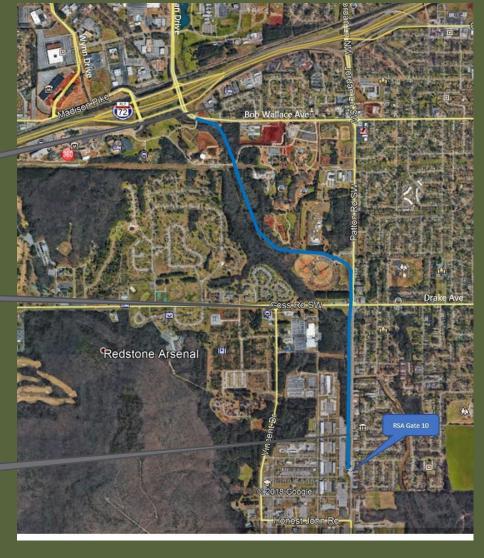
Project Cost: \$3,700,000

### Arsenal East Connector

**Bob Wallace Avenue** 

Goss Road

Patton Road

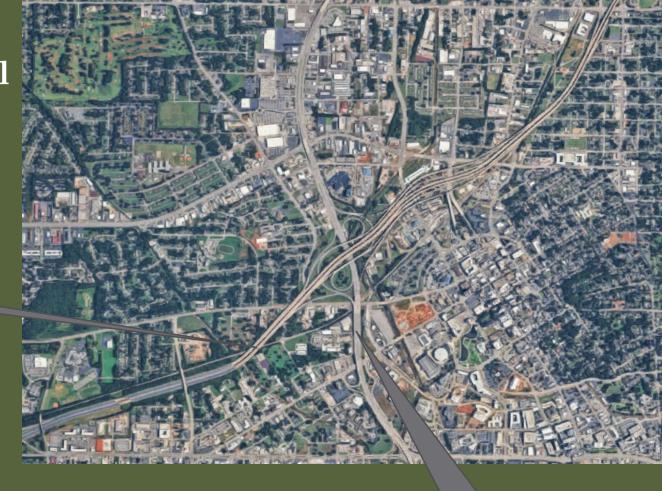


Status: Preliminary Engineering underway.

Estimated Cost: \$30,000,000

### I-565/Memorial Parkway Interchange Modification Study

I-565



Memorial Parkway

Status: The consultant is under contract.

Estimated Cost: \$1,500,000

## Total Amount of Work in Design and Construction

\$389,905,000